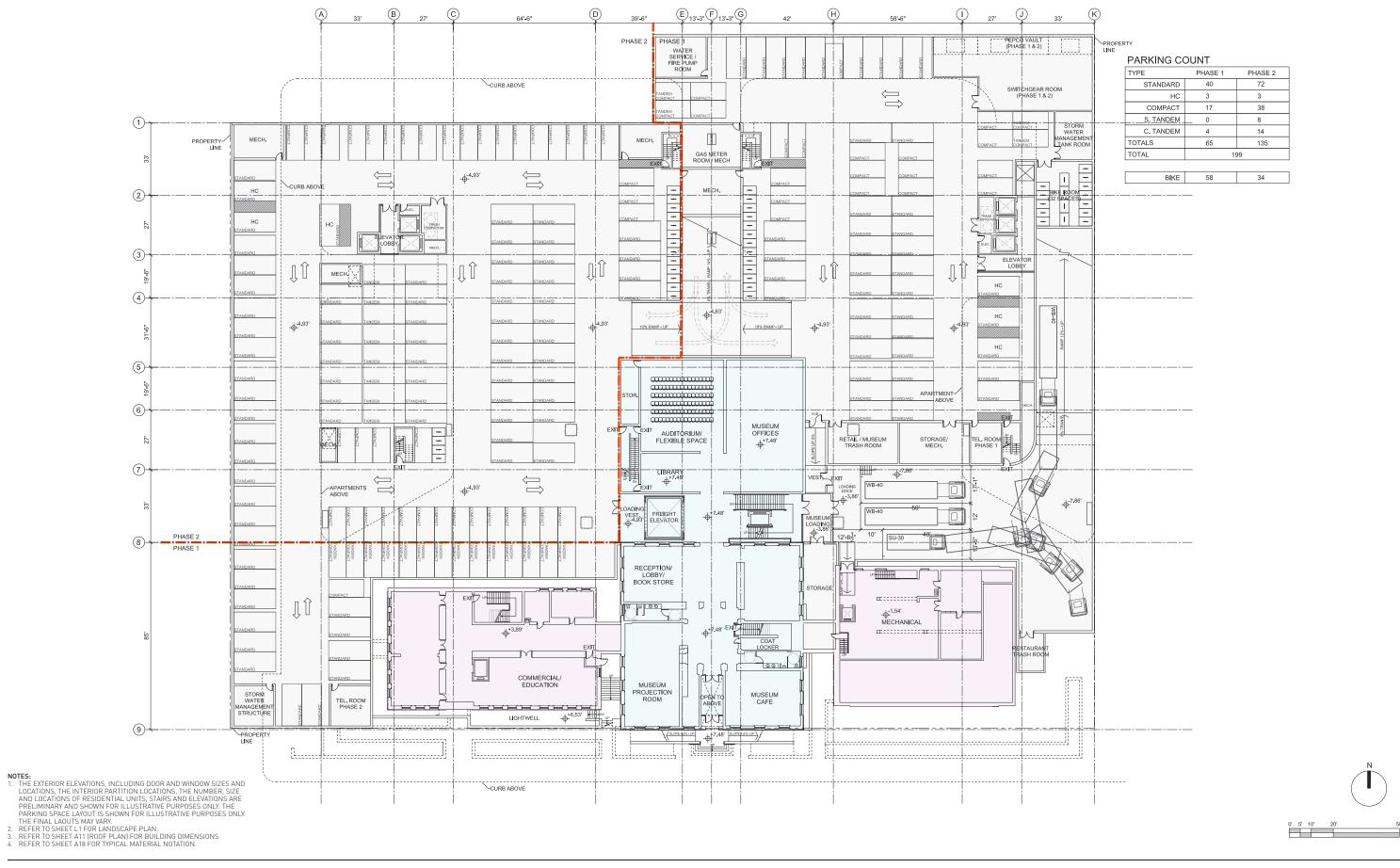


A02

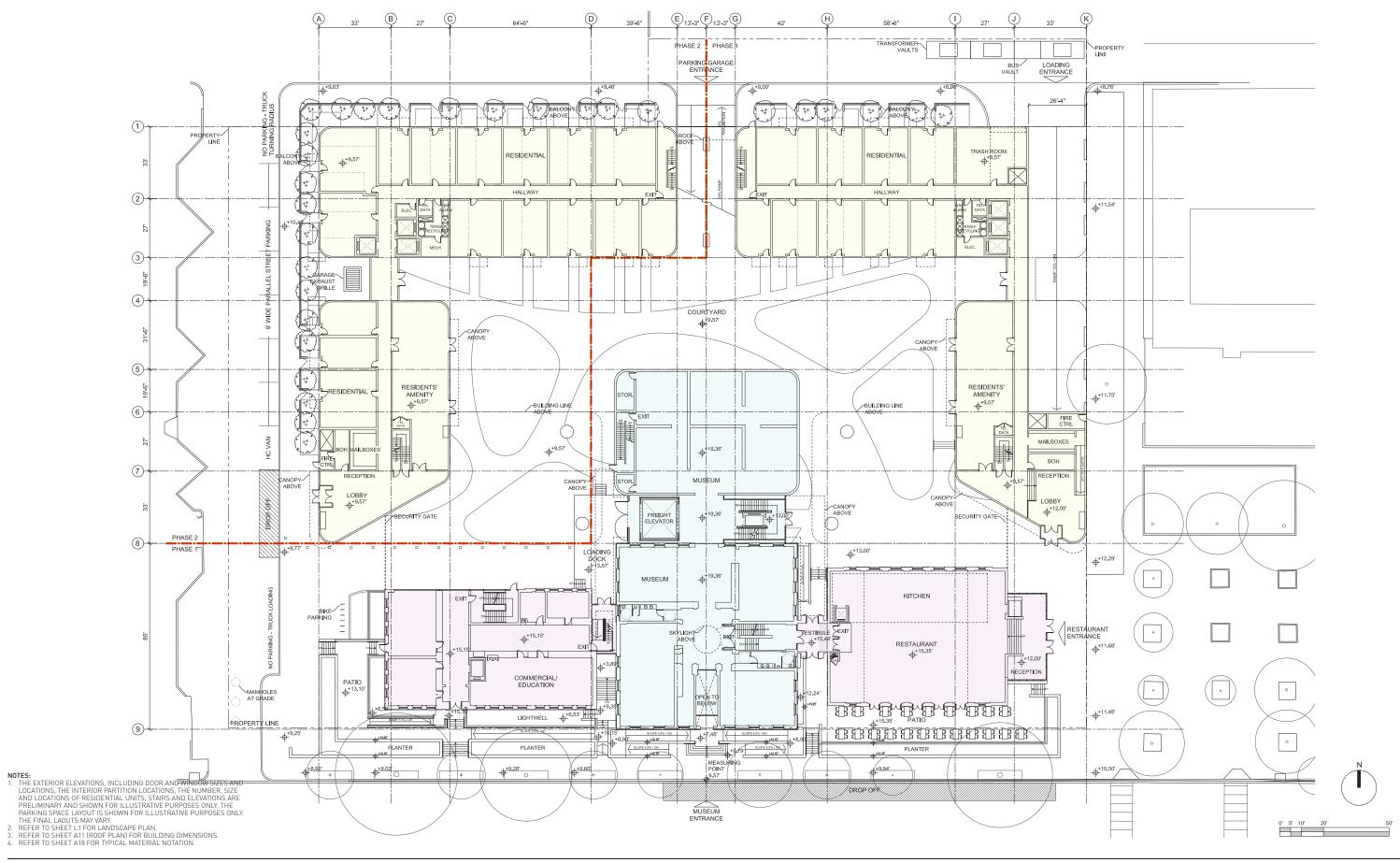
RANDALL SCHOOL 65 I Street, SW Washington, DC PUD SUBMISSION - REVISED MAY 31, 2013

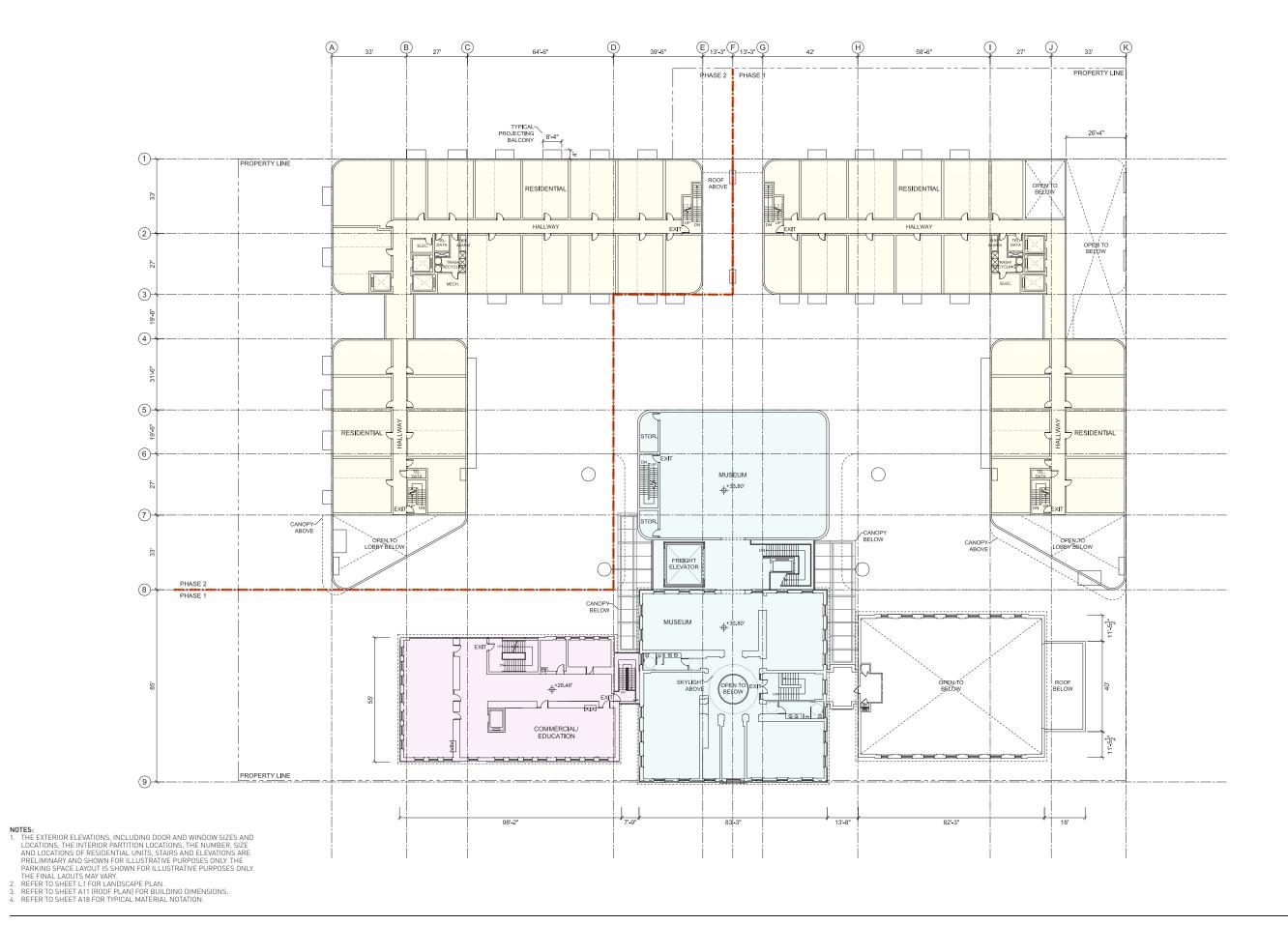


BT A

RANDALL SCHOOL 65 I Street, SW Washington, DC

PUD SUBMISSION - REVISED MAY 31, 2013



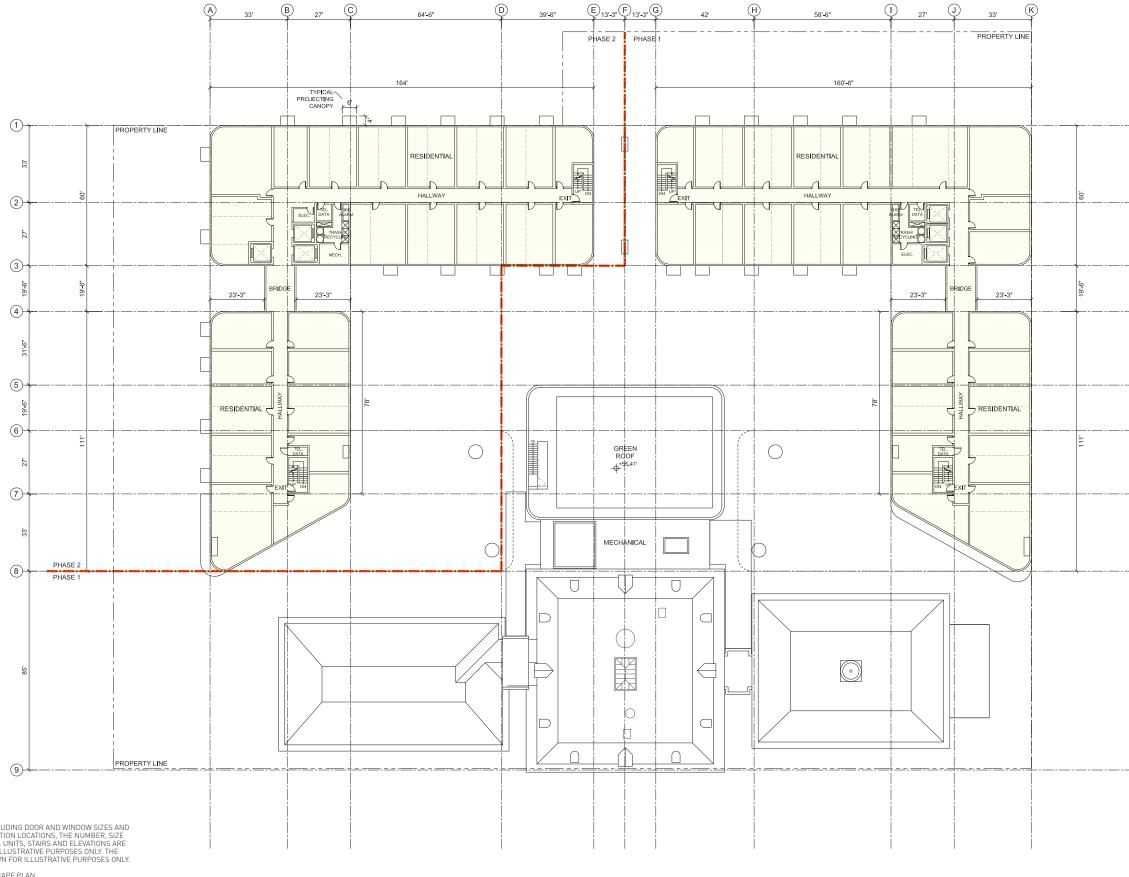


BT

PUD SUBMISSION - REVISED

MAY 31, 2013

LEVEL 2 PLAN





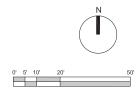
NOTES:

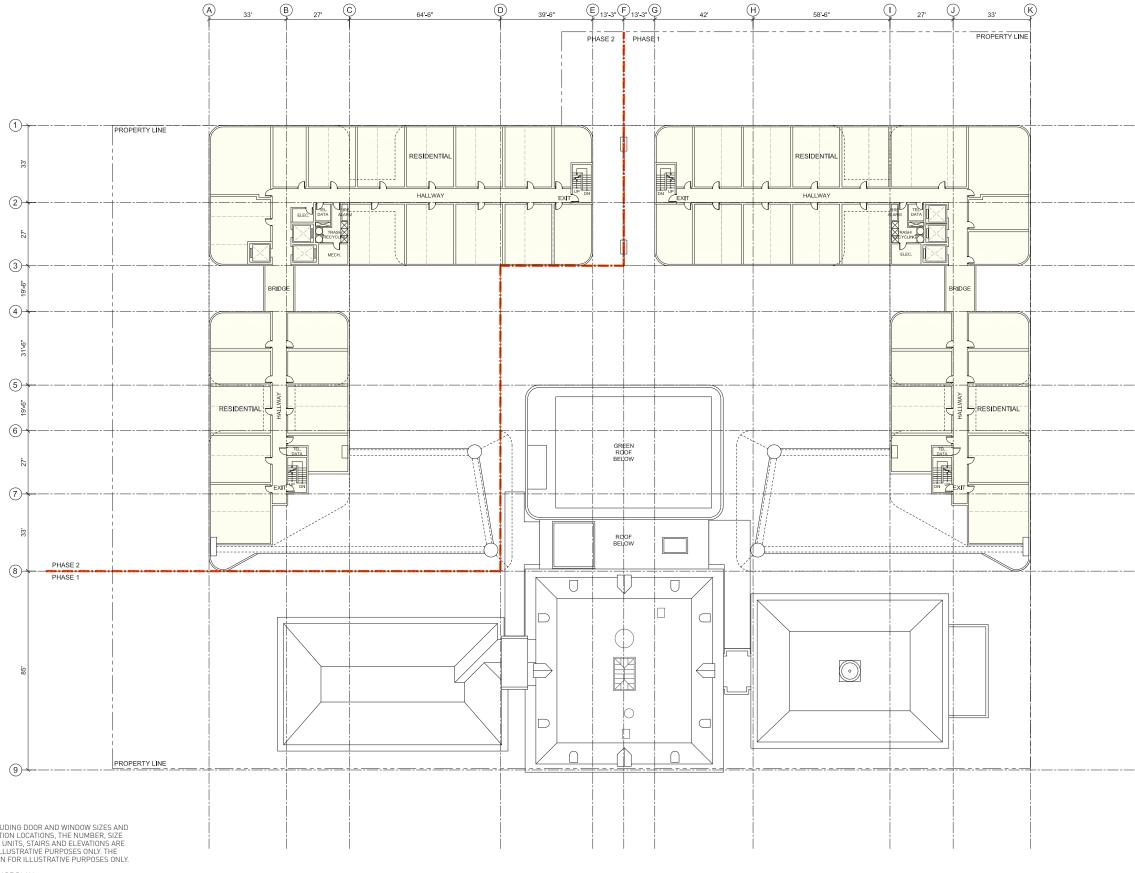
1. THE EXTERIOR ELEVATIONS, INCLUDING DOOR AND WINDOW SIZES AND LOCATIONS, THE INTERIOR PARTITION LOCATIONS, THE NUMBER, SIZE AND LOCATIONS OF RESIDENTIAL UNITS, STAIRS AND ELEVATIONS ARE PRELIMINARY AND SHOWN FOR ILLUSTRATIVE PURPOSES ONLY. THE PARKING SPACE LAYOUT IS SHOWN FOR ILLUSTRATIVE PURPOSES ONLY. THE FINAL LAOUTS MAY VARY.

2. REFER TO SHEET LI FOR LANDSCAPE PLAN.

3. REFER TO SHEET AIT (ROOF PLAN) FOR BUILDING DIMENSIONS.

4. REFER TO SHEET AIT (ROOF PLAN) FOR BUILDING DIMENSIONS.





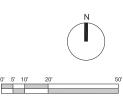
NOTES:

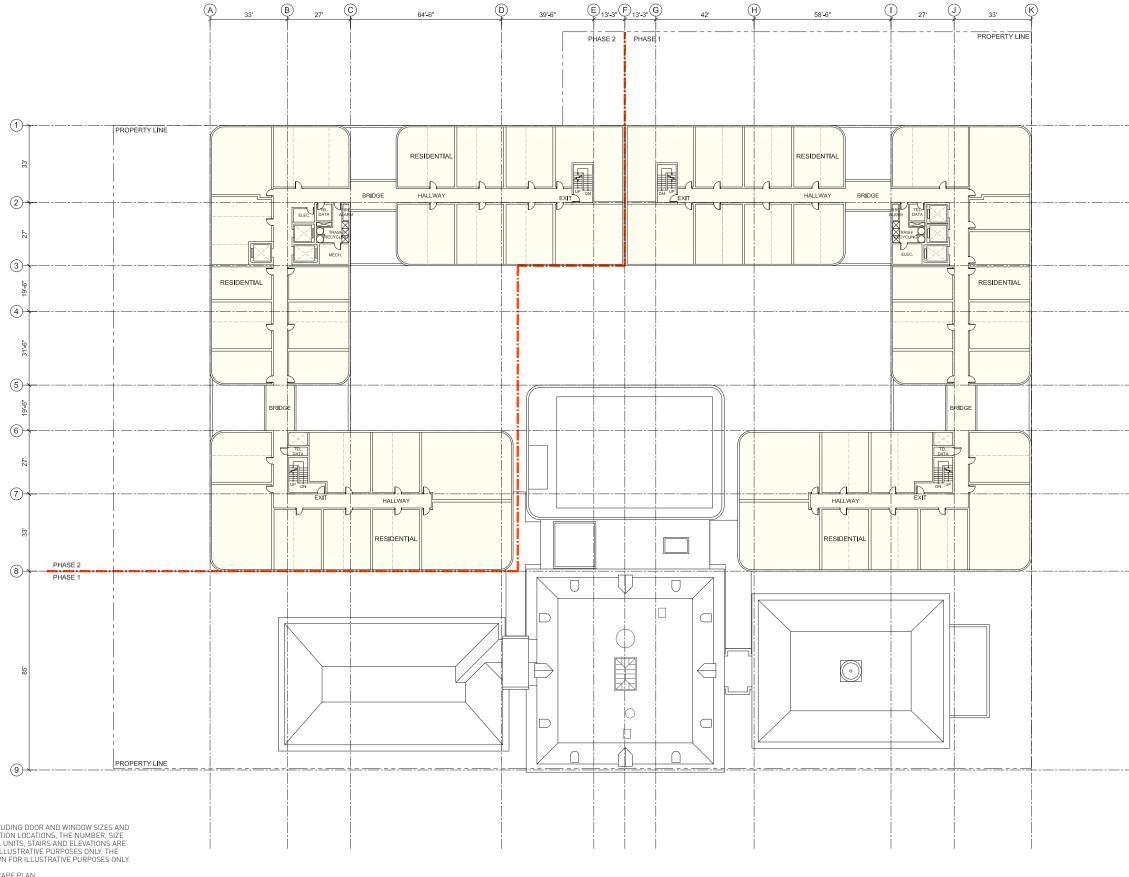
1. THE EXTERIOR ELEVATIONS, INCLUDING DOOR AND WINDOW SIZES AND LOCATIONS, THE INTERIOR PARTITION LOCATIONS, THE NUMBER, SIZE AND LOCATIONS OF RESIDENTIAL UNITS, STAIRS AND ELEVATIONS ARE PRELIMINARY AND SHOWN FOR ILLUSTRATIVE PURPOSES ONLY. THE PARKING SPACE LAYOUT IS SHOWN FOR ILLUSTRATIVE PURPOSES ONLY. THE FINAL LAOUTS MAY VARY.

2. REFER TO SHEET L1 FOR LANDSCAPE PLAN.

3. REFER TO SHEET A11 (ROOF PLAN) FOR BUILDING DIMENSIONS.

4. REFER TO SHEET A18 FOR TYPICAL MATERIAL NOTATION.







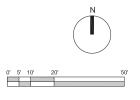
NOTES:

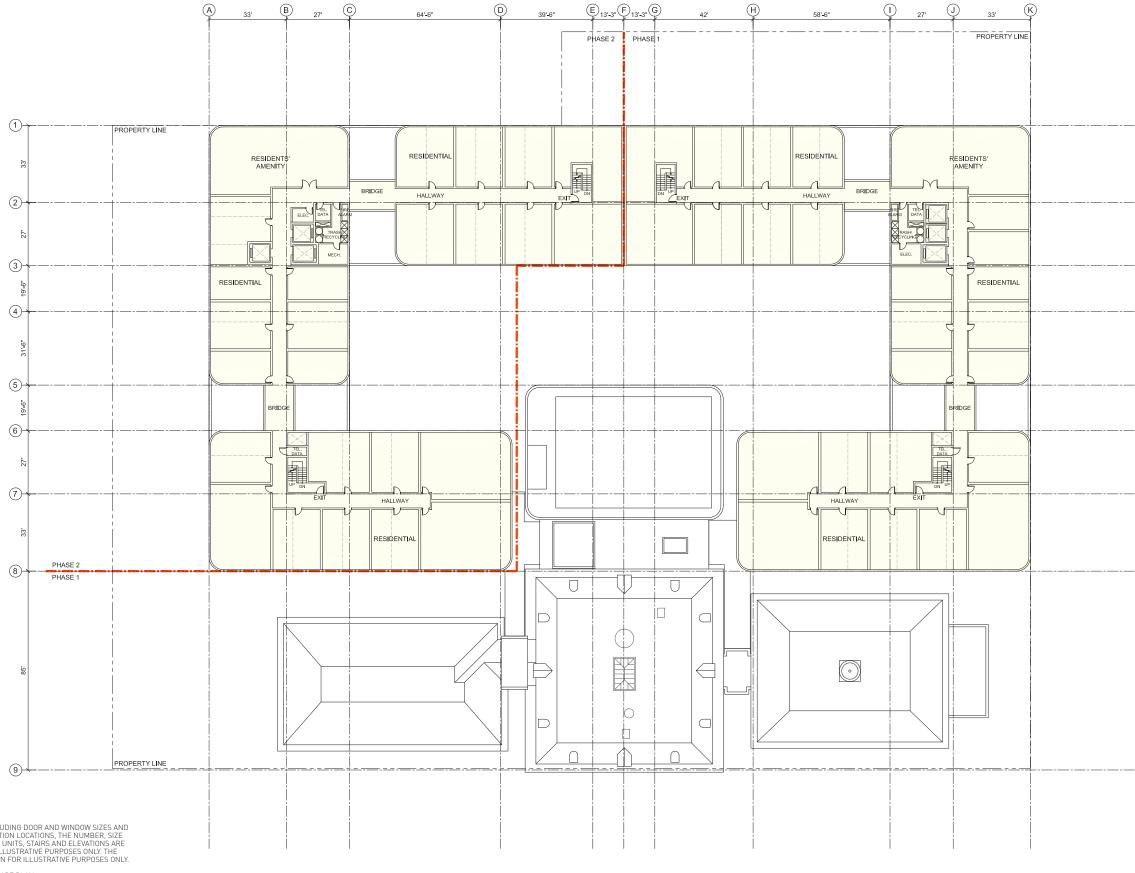
1. THE EXTERIOR ELEVATIONS, INCLUDING DOOR AND WINDOW SIZES AND LOCATIONS, THE INTERIOR PARTITION LOCATIONS, THE NUMBER, SIZE AND LOCATIONS OF RESIDENTIAL UNITS, STAIRS AND ELEVATIONS ARE PRELIMINARY AND SHOWN FOR ILLUSTRATIVE PURPOSES ONLY. THE PARKING SPACE LAYOUT IS SHOWN FOR ILLUSTRATIVE PURPOSES ONLY. THE FINAL LAOUTS MAY VARY.

2. REFER TO SHEET LI FOR LANDSCAPE PLAN.

3. REFER TO SHEET AIT (ROOF PLAN) FOR BUILDING DIMENSIONS.

4. REFER TO SHEET AIT (ROOF PLAN) FOR BUILDING DIMENSIONS.





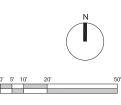
NOTES:

1. THE EXTERIOR ELEVATIONS, INCLUDING DOOR AND WINDOW SIZES AND LOCATIONS, THE INTERIOR PARTITION LOCATIONS, THE NUMBER, SIZE AND LOCATIONS OF RESIDENTIAL UNITS, STAIRS AND ELEVATIONS ARE PRELIMINARY AND SHOWN FOR ILLUSTRATIVE PURPOSES ONLY. THE PARKING SPACE LAYOUT IS SHOWN FOR ILLUSTRATIVE PURPOSES ONLY. THE FINAL LAOUTS MAY VARY.

2. REFER TO SHEET L1 FOR LANDSCAPE PLAN.

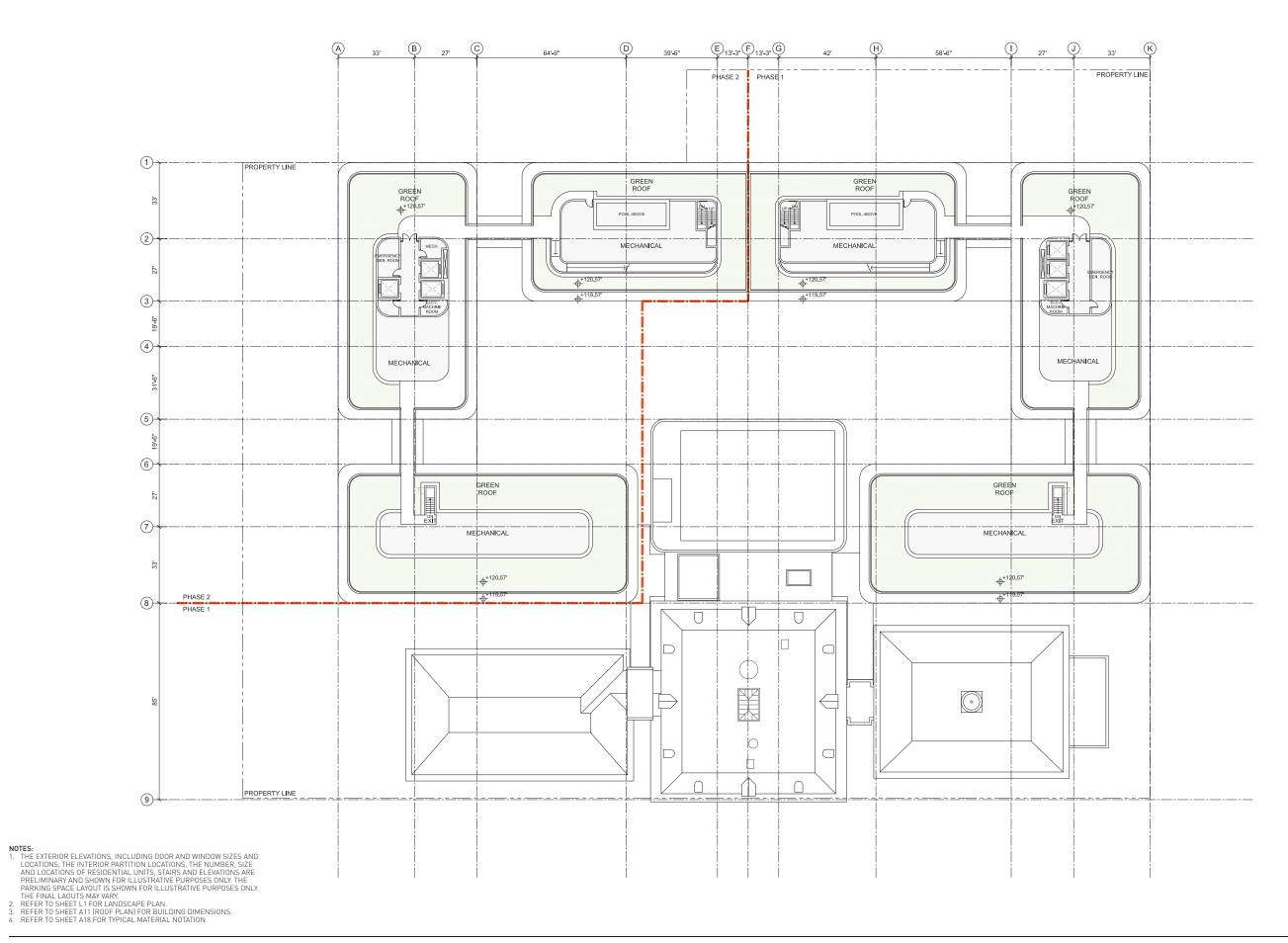
3. REFER TO SHEET A11 (ROOF PLAN) FOR BUILDING DIMENSIONS.

4. REFER TO SHEET A18 FOR TYPICAL MATERIAL NOTATION.



RANDALL SCHOOL

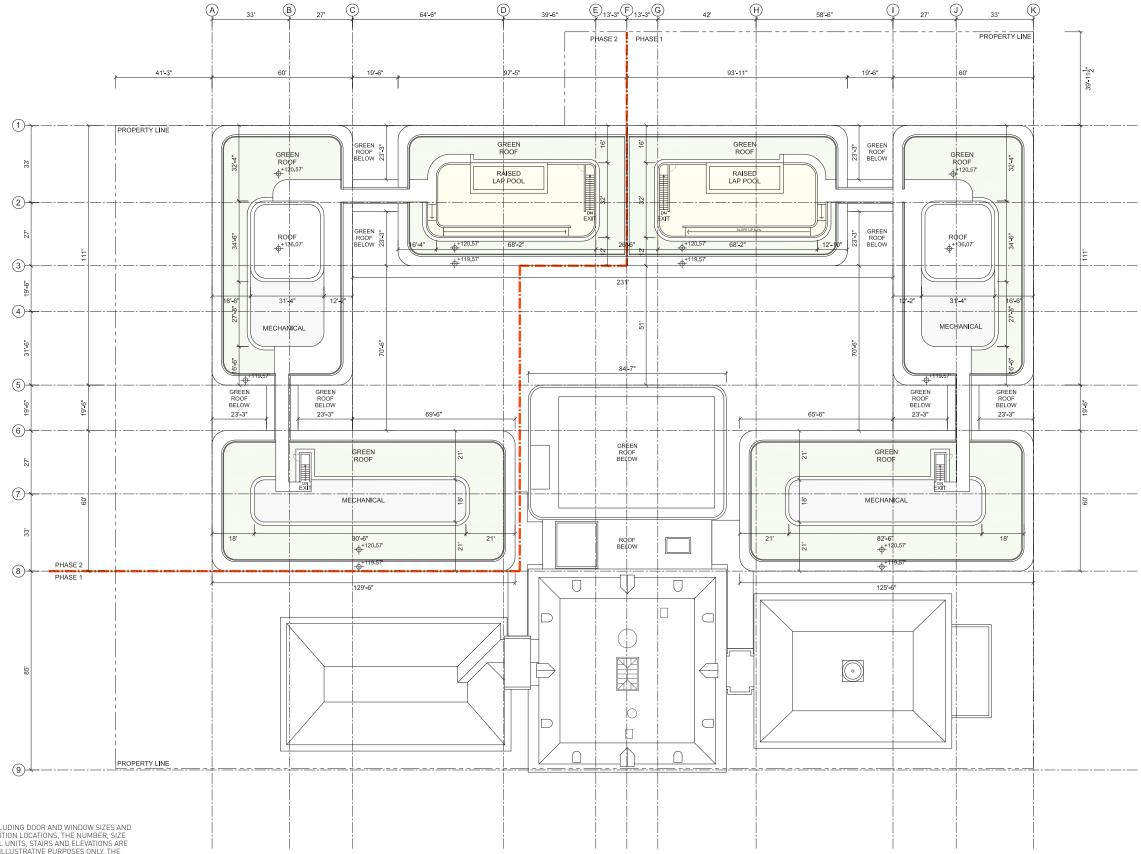
65 I Street, SW Washington, DC





A10 PENTHOUSE PLAN

RANDALL SCHOOL 65 I Street, SW Washington, DC PUD SUBMISSION - REVISED MAY 31, 2013



NOTES:

1. THE EXTERIOR ELEVATIONS, INCLUDING DOOR AND WINDOW SIZES AND LOCATIONS, THE INTERIOR PARTITION LOCATIONS, THE NUMBER, SIZE AND LOCATIONS OF RESIDENTIAL UNITS, STAIRS AND ELEVATIONS ARE PRELIMINARY AND SHOWN FOR ILLUSTRATIVE PURPOSES ONLY. THE PARKING SPACE LAYOUT IS SHOWN FOR ILLUSTRATIVE PURPOSES ONLY. THE FINAL LAOUTS MAY VARY.

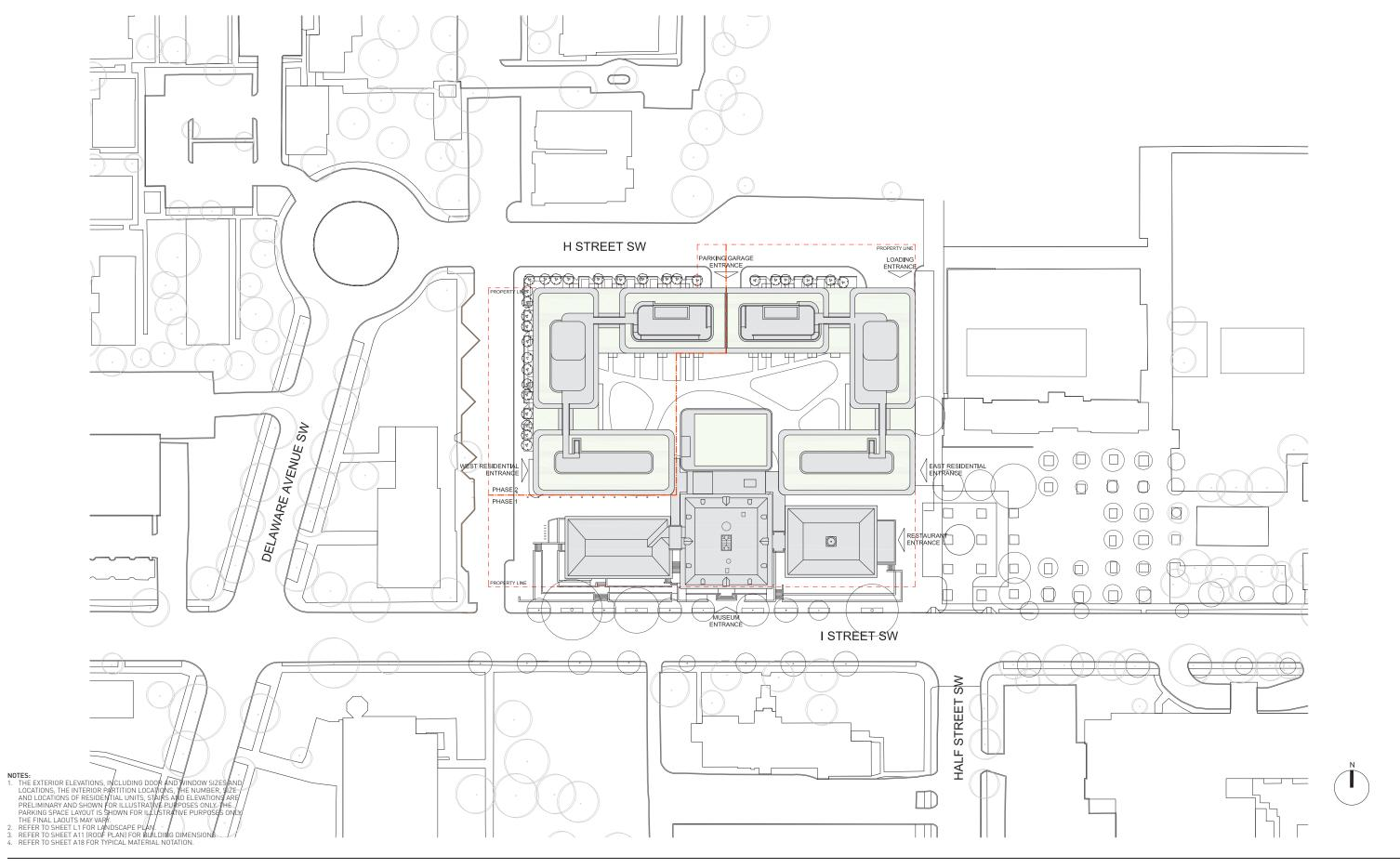
2. REFER TO SHEET L1 FOR LANDSCAPE PLAN.

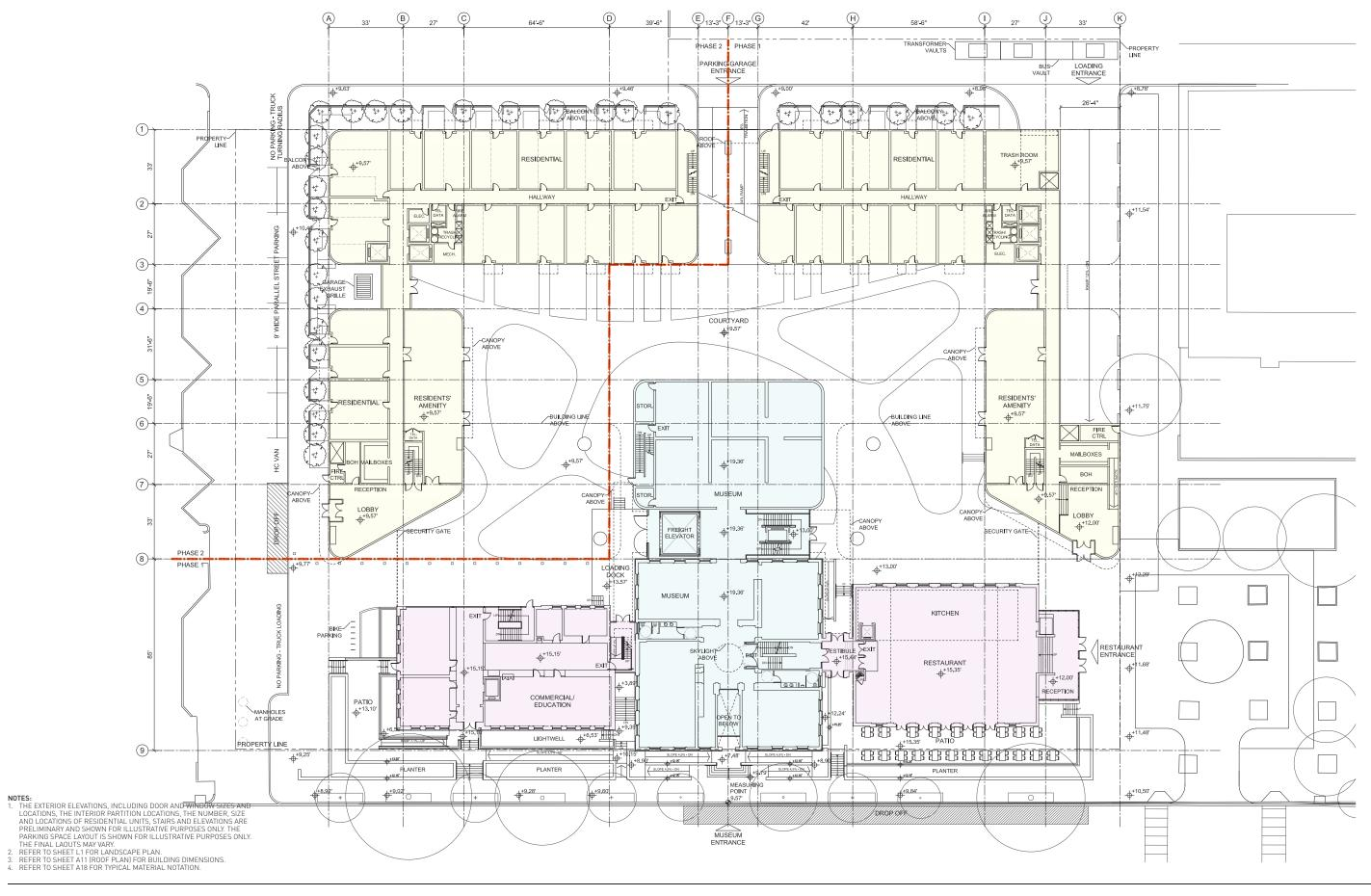
3. REFER TO SHEET A11 (ROOF PLAN) FOR BUILDING DIMENSIONS.

4. REFER TO SHEET A18 FOR TYPICAL MATERIAL NOTATION.

RANDALL SCHOOL

65 I Street, SW Washington, DC





BT A

RANDALL SCHOOL65 I Street, SW Washington, DC

PUD SUBMISSION - REVISED MAY 31, 2013